WELCOME

LID Briefing for NPDES Permittees (Cities & Counties)

Eastern Washington





Introduction

AWC LID briefing — Eastern WA

- AHBL
 - Wayne Carlson
 - Len Zickler
 - Holly Williams
- HDR
 - Robin Kirschbaum



Introduction

PRESENTATION OVERVIEW

- I. Introduction
- II. Why we are here
- III. What is LID?
- IV. What does the permit mean to me & my community?
- V. Questions & Evaluation



Introduction

PRESENTATION OVERVIEW

Beginning of a 4-5 year training process

-- Permittees

-- Engineers

-- Landscapers

-- Realtors

-- Composters

- Dept. of Ecology is prepared to help
- Feedback for what you need to move forward



- Leading cause of water quality impairment is stormwater runoff
- Clean Water Act
 - Framework for stormwater management
- Manage stormwater for two primary purposes:
 - 1. Flow Control
 - 2. Water Quality



Clean Water Act

- Permits are reissued every five years to comply with the Act's MEP standard
- Technology advances change what is deemed "practicable"
 - LID is example of an evolving science and is now required to be allowed



NPDES Phase II permit

- Ecology reissued the Eastern Washington NPDES
 Phase II Municipal Stormwater Permit on August 1,
 2012 (becomes effective August 2014)
- The new permit will change the focus from "should encourage" to "shall allow"



LID differs from traditional stormwater management practices in the following ways:

- Traditional practices
 - Centralized
 - Constructed to collect & remove runoff quickly
 - Traditionally to clear & grade the site
- LID practices
 - Smaller
 - Decentralized
 - Integrated within the landscape



• Stakeholders participated in a 2-year process to define LID:

"Low-impact development (LID) is a stormwater and land use management strategy that strives to mimic pre-disturbance hydrologic processes of infiltration, filtration, storage, evaporation, and transpiration by emphasizing conservation, use of on-site natural features, site planning, and distributed stormwater management practices that are integrated into a project design."

Source: Department of Ecology's Phase II Municipal Stormwater Permit



LID has an important water quality role in jurisdictions even for jurisdictions where infiltration to groundwater is infeasible due to poorly draining soils, shallow depth to bedrock, etc.



Challenges with conventional stormwater facilities

- Large facilities that take up a lot of room
- Aging infrastructure
- Increase runoff volumes
- Increase pollutant discharges
- Create "flashy" storm events
- Reduce groundwater recharge & results in lower stream flows in critical late summer months



Conventional stormwater facilities







LID stormwater facilities

- Reduces volume thereby minimizing high flows
- Removes pollutants from stormwater
- Replenishes streams and wetlands
- Reduces size of conventional stormwater facilities
- Increases open space
- Visually attractive
- Can result in construction and maintenance cost savings
- Can increase densities
- Can increase public safety



LID stormwater facilities Multiple functions





LID stormwater facilities

Aesthetically pleasing





LID stormwater facilities Size





LID stormwater facilities Options for a variety of design challenges







LID stormwater facilities Maintenance

- LID practices require maintenance
- May be less costly than conventional facilities



LID stormwater facilities

Maintenance





Conventional

LID



Eastern WA Phase II NPDES permit overview

- Permit becomes effective August 2014
- Permittees must allow the use of LID practices
- This may involve revising and amending local codes and standards to remove barriers to the use of LID



Bioretention







Permeable Pavement










Rain Gardens (small projects only)







Dispersion







Downspout Dispersion







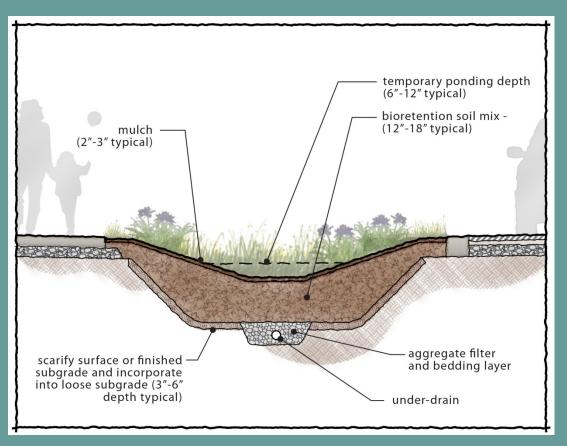
Sheet Flow







Perforated stub-out connections







Vegetated roofs







Rainwater Harvesting





Minimal Excavation Foundations







Development Code Review

& Amendment Goals

- Reduce impervious surface
- Protect native vegetation
- Reduce stormwater runoff



LID Key Principles

- Allowing LID is more than the structural BMPs. Nonstructural practices should also be allowed.
- Non-structural LID <u>principles</u> include:
 - Conserve Vegetation
 - Reduce & Disconnect Impervious Surfaces
 - Distribute small-scale techniques
 - Infiltrate on site

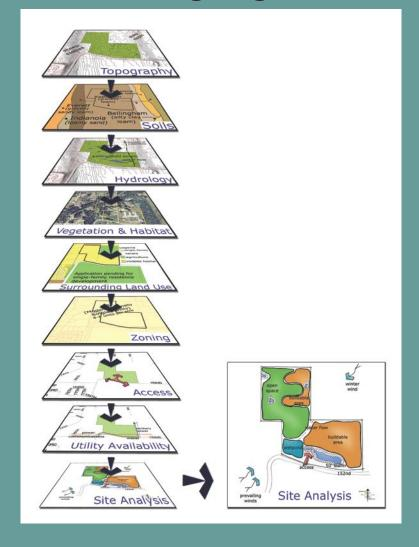


Potential code amendments for implementing LID principles

- Reduced road width
- Changes in road layout and orientation
- Clustering
- Higher building & smaller footprints
- Parking regulations
- Landscaping using bioretention



Site Analysis Code Language





Narrow Road Standards



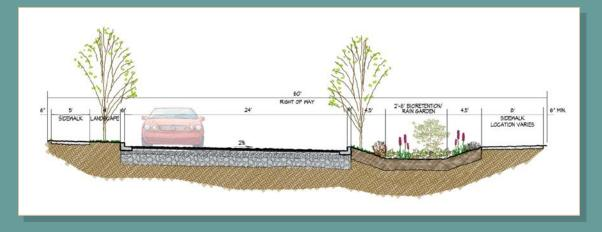




Road Layout & Orientation Standards

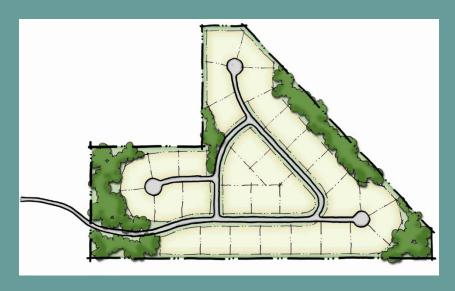








Clustering/PUD Code Provisions



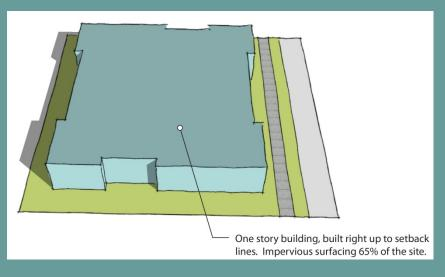




Low Impact Development



Minimizing Impervious Surfaces Through Taller Structures








Examining Existing Parking Regulations





Integrating Bioretention Into Required Parking Lot Landscaping





Development Code Review & Amendment



DEADLINES:

December 31, 2017


To remove barriers to the use of LID practices from codes and standards

 Timing was designed to be coordinated with major 10 year GMA updates although not all permittees are required to plan under GMA



STEPS:

- Assemble Team
- 2. Understand LID topics to Address
- 3. Review Existing Codes & Standards for Barriers
- 4. Remove Barriers
- 5. Review & Adopt
- 6. Implementation





1. Assemble Team

- Large undertaking that will require you to assemble a team of various departments to work together
 - public works, planning, fire marshal, building,
 maintenance/inspections, etc.





2. Understand LID topics to Address

- Site planning
- Healthy soils
- Landscaping, native vegetation& street landscaping
- Hard & impervious surfaces
- Bulk & dimensional standards
- Clearing & grading
- Streets & roads

- Parking
- Design Guidelines & Standards
- Stormwater & maintenance management
- Subdivision & planned use development
- Critical areas & shoreline management



3. Review Existing Codes & Standards (Barriers Analysis)

BENCHMARK/OBJECTIVE	CODE REFERENCE AND SUMMARY OF EXISTING STANDARD	GAP BETWEEN EXISTING STANDARD AND BENCHMARK (OPPORTUNITY TO IMPROVE)
Are curb and gutters required for most residential street sections?	§ 9-4.159 – Curbs, Gutters and Sidewalks Standard Drawing Nos. 401, 402, 405	Yes. Within the urban services line, residential street sections (local) are required to have curb and gutter. Outside the urban services line, rural street sections are not required to have curb and gutter.
Do adopted street sections allow for the use of open treatment and conveyance of stormwater within landscape strips?		The code is silent on this design alternative.



4. Remove Barriers

City of Newcastle. 18.21.080 Native vegetation areas

- A. For the purposes of this Chapter, native vegetation areas shall have a tree density of one native tree for every 600 square feet.
- B. Native vegetation area includes native, undisturbed areas or rehabilitation of previously disturbed areas. Native vegetation areas may integrate passive recreation facilities. Active recreation areas shall not count towards native vegetation areas total.
- C. For the purposes of calculating the required native vegetation area required in 18.21.050-1, inundated lands shall not be included; however, other sensitive areas and their buffers may be included within the Native Vegetation Area boundaries. Land below an ordinary high water mark shall not be counted towards the required native vegetation.
- D. Native Vegetation Areas shall be forested or reforested.
 - Native Vegetation Areas that do not contain sufficient tree canopy coverage shall be planted with native or near native trees at the minimum tree density specified in 18.21.080(A) and shall be replanted in accordance with 18.16.090(C) and (D) for broadleaf and evergreen trees, respectively. This requirement does not apply to areas addressed by Chapter 18.24.
 - Native Vegetation Areas shall be planted with vegetation that is indigenous to the Pacific Northwest or suitable for the Pacific Northwest climate.
 - A minimum of 25% replanted trees shall be of deciduous species and a minimum of 25% replanted trees shall be coniferous species.
- E. Existing native vegetation, forest litter, and understory shall be preserved to the extent possible in the Native Vegetation Areas in order to reduce flow velocities and encourage the dispersion of the storm water on the site. Runoff discharged into native



5. Review & Adopt





6. Implementation

- The change to LID will represent a paradigm shift that will affect the way you do business
 - Education & Training
 - Maintenance




ASSISTANCE

- Ecology is aware of the work ahead of you and wants to help
 - Resources
 - Contact
 - Feedback



Integrating LID into Local Codes:

A Guidebook for Local Governments





Other Resources:

Ecology's stormwater website:

http://www.ecy.wa.gov/programs/wq/stormwater/index.html

Washington Stormwater Center LID portal:

http://www.wastormwatercenter.org/low-impact/

EPA's Green Infrastructure website:

http://water.epa.gov/infrastructure/greeninfrastructure/index.cfm

Puget Sound Partnership's stormwater and LID website:

http://www.psp.wa.gov/stormwater.php

Puget Sound Partnership's Resource Center website:

http://www.psparchives.com/our_work/stormwater/stormwater_resources.htm#bio





Association of Washington Cities LID website:

http://www.awcnet.org/TrainingEducation/LowImpactDevelopment.aspx

Other Resources:

Ecology studies:

LID Cost Analysis

Maintenance Manual

Raingarden Handbook (update)





Questions & Evaluation

Questions & Evaluation

FEEDBACK

- What do you need from Ecology for your local government to make the transition?
- What does your community need?
 - Training for developers?
 - Public education?



Questions & Evaluation

THANK YOU!

Wayne E. Carlson, AICP, LEED AP

AHBL, Inc.

827 West 1st Avenue

Suite 301

Spokane, WA 99201-3912

(509) 252-5019

wecarlson@ahbl.com

